





CONCEPT DESIGN PACKAGE
May 2017

Welcome Bienvenido Talofa 歡处



AGENDA

- 1. Project Team
- 2. Site Context
- 3. Goals & Process
- 4. Concept Design
- 5. Public Comments



PROJECT TEAM

Francisco Park Conservancy

FPC Board of Directors & Committees

SF Recreation & Parks Department

Phil Ginsburg Dana Ketcham Stacy Bradley

Anne Baskerville Lisa Bransten Cara Ruppert

450 Architects - Architect

Richard Parker

Lutsko Associates landscape - Landscape Architects

Ron Lutkso

GLS Landscape/Architecture - Landscape Architects

Gary Strang

Sherwood Design Engineers - Civil Engineering

Bry Sarte Cody Anderson

Architectural Resources Group - Historical Consultants

Steve Farneth

Cahill Contractors - Pre-Construction Services

Chuck Palley

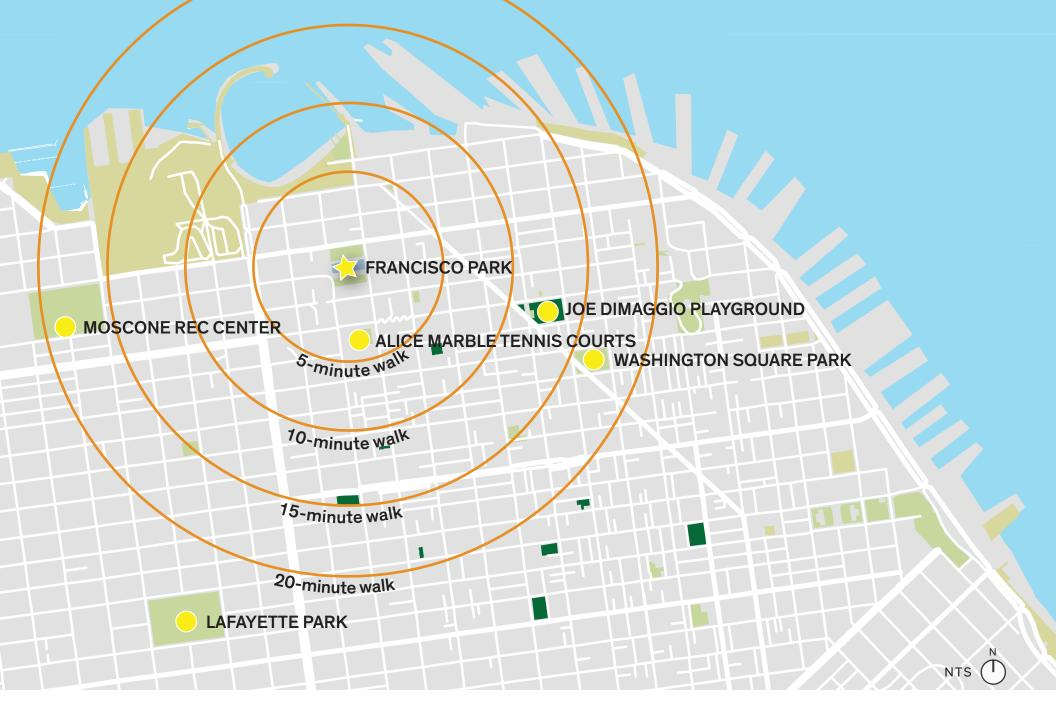




SITE CONTEXT



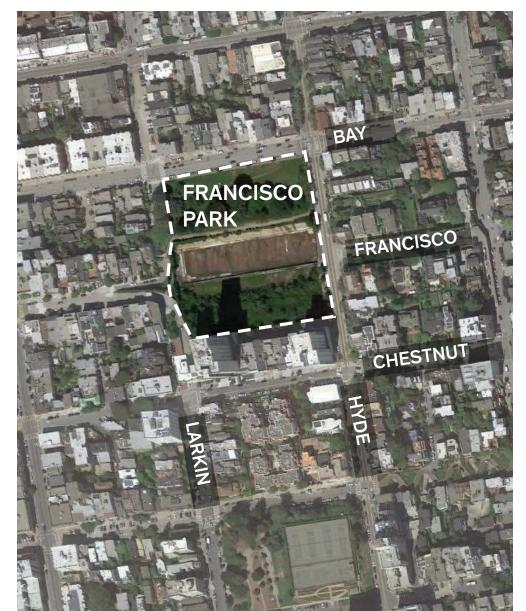




NEIGHBORHOOD PARKS AND PLAYGROUNDS









2.26 ACRES



4.5 ACRES 11.49 ACRES

PARK CONTEXT






CONCEPT DESIGN PACKAGE



SITE HISTORY



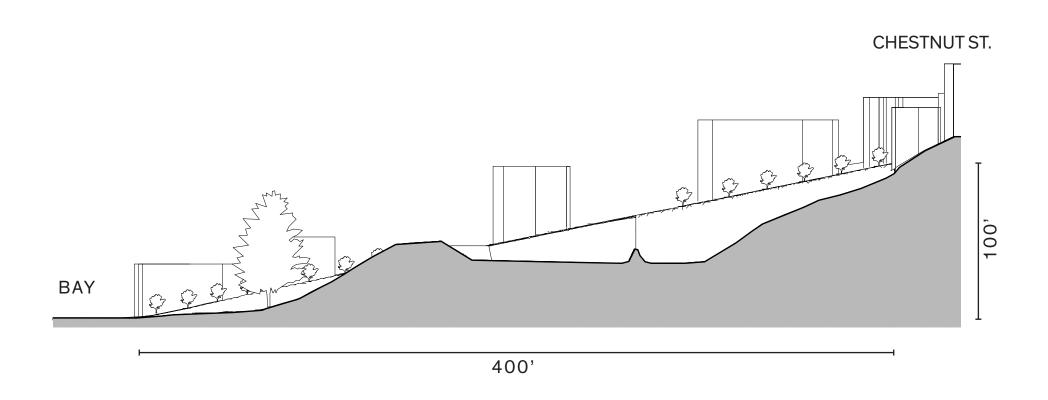




EXISTING SITE







EXISTING SITE SECTION





GOALS & PROCESS





PROJECT CHALLENGES & OPPORTUNITIES

- Topography
- Diverse user groups
- New park in existing neighborhood
- Historic preservation
- ADA accessibility
- Water conservation
- Habitat
- Safety
- Maintenance



PROJECT GOALS

- A public park accessible to the entire city
- Connect open space and communities
- Include active and passive uses
- Celebrate Bay Area views
- Safe, well-maintained space day and night
- Feature historical water education story
- Create habitat for wildlife
- Maximize sustainability and water conservation
- Easy to maintain



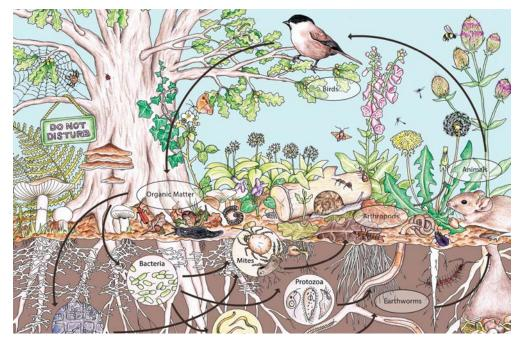








DESIGN INSPIRATION - USES









DESIGN INSPIRATION - ECOLOGY









Chrissy Field



Battery Godfrey/Golden Gate Trail

DESIGN INSPIRATION - PRESERVATION









- Community outreach ongoing since 2012
- Public meetings held in September, November, and January in partnership with SF Recreation & Parks Department
- Smaller focus group meetings and outreach to community organizations ongoing
- Online design survey posted in October, collected 900+ responses

OUTREACH PROCESS





COMMUNITY SUPPORT

Alive & Free/Omega Boys Club Russian Hill Improvement Association

Aquatic Park Neighbors Russian Hill Neighbors

Chinatown Child Development Center San Francisco Beautiful

Coalition for San Francisco Neighborhoods San Francisco League of Conservation Voters

Galileo Academy San Francisco Parks Alliance

Golden Gate Audubon Society San Francisco Tomorrow

Golden Gate National Parks Conservancy Self-Help for the Elderly

Nature in the City Sierra Club, Bay Chapter

North Beach Neighbors South End Rowing Club

Middle Polk Neighborhood Association Telegraph Hill Dwellers

Parks and Recreation Open Space TEL-HI Neighborhood Center

Committee (PROSAC)

Wu Yee Children's Services

Russian Hill Community Association
YMCA of San Francisco (Chinatown)

"This is a special space, requiring visionary plans and careful stewardship. It should be a model for an urban park in San Francisco, and feature as many sustainable aspects as possible."

"No light pollution, I hope that park lighting won't block the night time views"

"I'd love to see a fully enclosed and partitioned dog park"

"Habitat, yes to birds, bees and pollinators!"

"Reserve highest space for best views."

"...wild and natural children's playground, flowers to pick."

"Sculptures reflecting the City's multicultural heritage"

"Community Garden!"

"Water could be the unifying theme of the park: educationally throughout, a water feature for children, a part of the public art"

"It would be great to add a good quality turf soccer field with lights . . . Better athletes, better people!"

"Love green roofs and modern restrooms"

"Soccer field focused on youth use is greatly needed! Kids & family life need more support in North Beach!"

COMMUNITY FEEDBACK





1. Larger, flatter **open space** for recreation, including soccer, picnics, etc.



1. Increased main lawn flat area by 60% allowing for diverse uses, including U10 soccer practice





- 1. Larger, flatter **open space** for recreation, including soccer, picnics, etc.
- 1. Increased main lawn flat area by 60% allowing for diverse uses, including U10 soccer practice
- 2. Preserve and highlight the **cultural resource** of the historic reservoir site
- 2. Adjusted slope at Bay Street side of main lawn to preserve more of the historic reservoir's berm





- 1. Larger, flatter **open space** for recreation, including soccer, picnics, etc.
- 1. Increased main lawn flat area by 60% allowing for diverse uses, including U10 soccer practice
- 2. Preserve and highlight the **cultural resource** of the historic reservoir site
- 2. Adjusted slope at Bay Street side of main lawn to preserve more of the historic reservoir's berm
- 3. Make ADA paths a more **gradual** grade
- 3. Nearly all paths reduced to 5% grade, allowing for greater accessibility





- 1. Larger, flatter **open space** for recreation, including soccer, picnics, etc.
- 1. Increased main lawn flat area by 60% allowing for diverse uses, including U10 soccer practice
- 2. Preserve and highlight the **cultural resource** of the historic reservoir site
- 2. Adjusted slope at Bay Street side of main lawn to **preserve** more of the historic reservoir's berm
- 3. Make ADA paths a more **gradual** grade
- 3. Nearly all paths reduced to 5% grade,
 allowing for greater accessibility

- 4. Conserve **native** plants and trees
- 4. Adjusted placement of walking paths to preserve additional decades-old trees





- 1. Larger, flatter **open space** for recreation, including soccer, picnics, etc.
- 1. Increased main lawn flat area by 60% allowing for diverse uses, including U10 soccer practice
- 2. Preserve and highlight the **cultural resource** of the historic reservoir site
- 2. Adjusted slope at Bay Street side of main lawn to **preserve** more of the historic reservoir's berm
- 3. Make ADA paths a more **gradual** grade
- 3. Nearly all paths reduced to 5% grade, allowing for greater accessibility

- 4. Conserve **native** plants and trees
- 4. Adjusted placement of walking paths to preserve additional decades-old trees
- 5. Seamlessly **incorporate** historical interpretive element into overall park design
- 5. Historic interpretive element now on **primary circulation** path with playground adjacent





- 1. Larger, flatter **open space** for recreation, including soccer, picnics, etc.
- 1. Increased main lawn flat area by 60% allowing for diverse uses, including U10 soccer practice
- 2. Preserve and highlight the **cultural resource** of the historic reservoir site
- 2. Adjusted slope at Bay Street side of main lawn to **preserve** more of the historic reservoir's berm
- 3. Make ADA paths a more **gradual** grade
- 3. Nearly all paths reduced to 5% grade,
 allowing for greater accessibility

- 4. Conserve **native** plants and trees
- 4. Adjusted placement of walking paths to preserve additional decades-old trees
- 5. Seamlessly **incorporate** historical interpretive element into overall park design
- 5. Historic interpretive element now on primary circulation path with playground adjacent
- 6. Discreet, safe restrooms situated **close to children's playground**
- 6. Moved children's playground to be within sight line of restroom facilities





- 1. Larger, flatter **open space** for recreation, including soccer, picnics, etc.
- 1. Increased main lawn flat area by 60% allowing for diverse uses, including U10 soccer practice
- 2. Preserve and highlight the **cultural resource** of the historic reservoir site
- 2. Adjusted slope at Bay Street side of main lawn to **preserve** more of the historic reservoir's berm
- 3. Make ADA paths a more **gradual** grade
- 3. Nearly all paths reduced to 5% grade, allowing for greater accessibility

- 4. Conserve **native** plants and trees
- 4. Adjusted placement of walking paths to preserve additional decades-old trees
- 5. Seamlessly **incorporate** historical interpretive element into overall park design
- 5. Historic interpretive element now on primary circulation path with playground adjacent
- 6. Discreet, safe restrooms situated **close to children's playground**
- 6. Moved children's playground to be within sight line of restroom facilities





PROPOSED PARK RULES

As a "neighborhood park," certain park activities will be allowed with a permit issued by RPD and other activities will not be permitted.

ACTIVITIES ALLOWED BY PERMIT

- Large picnics over 25 people
- U10 soccer practices

- Weddings
- Film and photography

PROPOSED PROHIBITED ACTIVITIES

- Alcohol
- Smoking
- Fires/cooking
- Camping
- Littering
- Amplified sound
- Dangerous or disorderly conduct

- Aircraft, large balloons or drones
- Temporary structures
- Wheeled conveyances, except wheelchairs, strollers and small toys
- Concessions/commercial use
- Off-leash animals, except inside enclosed dog run



CONCEPT DESIGN



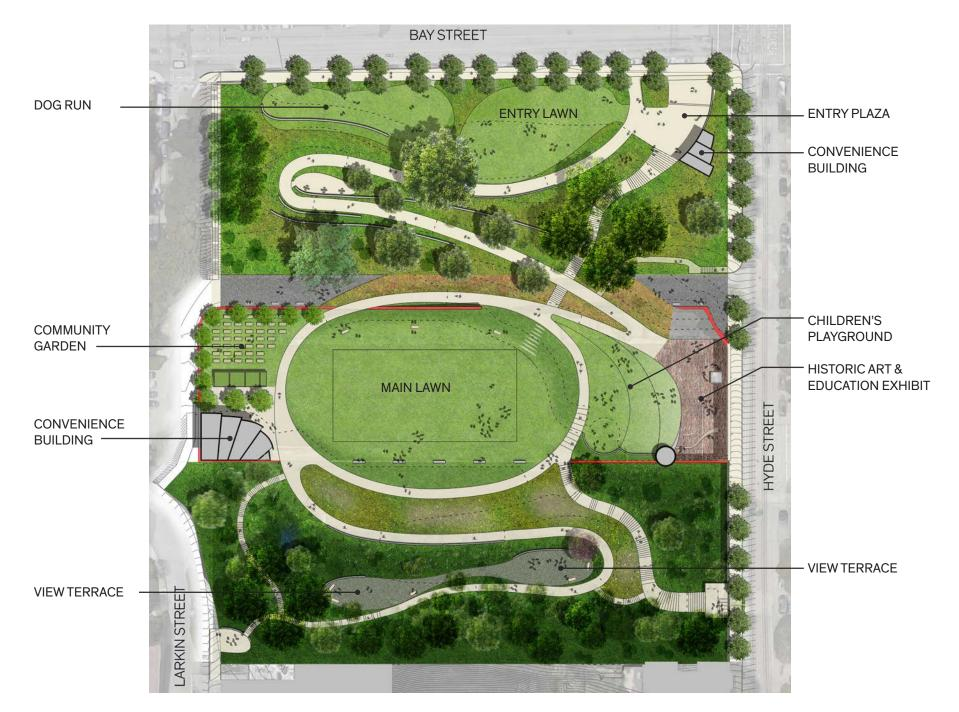




CONCEPT DESIGN - BEFORE







CONCEPT DESIGN







CONCEPT DESIGN - BAY STREET

- Nearly all paths reduced to 5% grade, allowing for greater accessibility
- Moved children's playground adjacent to historic interpretive program and separated children from dog run.





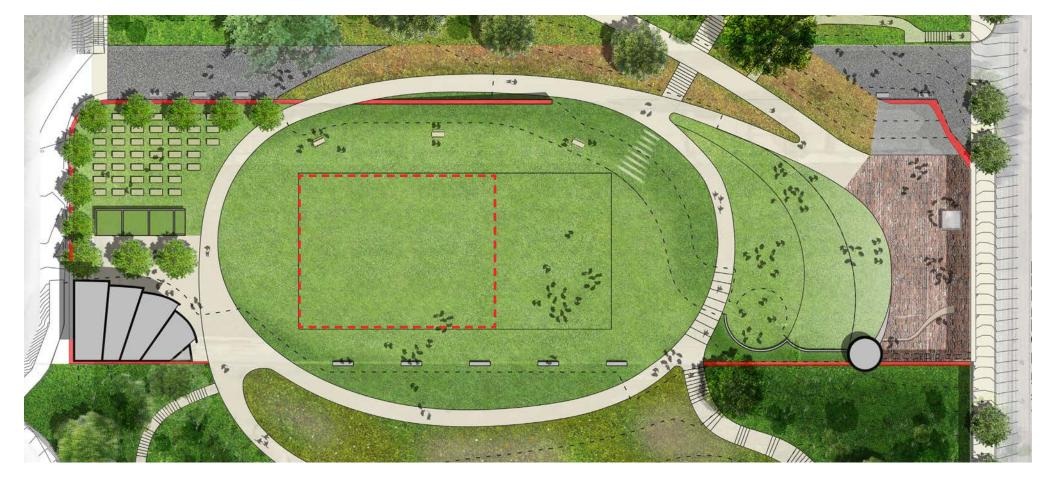


CONCEPT DESIGN - MAIN LAWN

- Increased main lawn flat area by 60% allowing for diverse uses, including U10 soccer practice
- Moved children's playground adjacent to historic interpretive program and separated children from dog run.
- Historic interpretive element now on primary circulation path and playground has been moved adjacent







MAIN LAWN - BEFORE AND AFTER

- Increased main lawn flat area by 60% allowing for diverse uses, including U10 soccer practice
- Moved children's playground adjacent to historic interpretive program and separated children from dog run.
- Historic interpretive element now on primary circulation path and playground has been moved adjacent





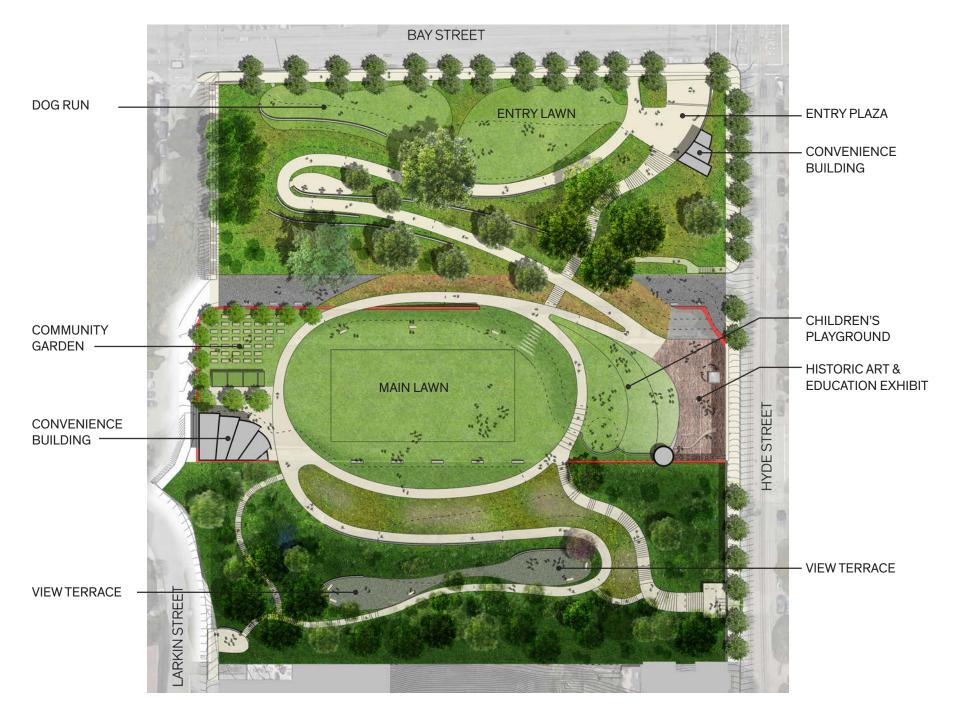


CONCEPT DESIGN - VIEW TERRACES

- Increased habitat area at higher elevations of park allowing for greater diversity of wildlife, plants, etc.
- Consolidated view terraces creating larger buffer zone







CONCEPT DESIGN







CONCEPT DESIGN: MATERIALS










MATERIALS: PATHS









MATERIALS: PLAZAS









MATERIALS: SITE WALLS











MATERIALS: OVERLOOKS








MATERIALS: STAIRS







MATERIALS: BENCHES








CONCEPT DESIGN - PLANTING









PLANTING: STREET TREES








PLANTING: PLAZAS







PLANTING: PLAZAS







PLANTING: SCREENING SCRUBS










PLANTING: TEA TREE GROVE







PLANTING: OAK GROVE







PLANTING: WOODLAND UNDERSTORY








PLANTING: WOODLAND CANOPY







PLANTING: MEADOW








PLANTING: LAWN







PLANTING: COASTAL SCRUB







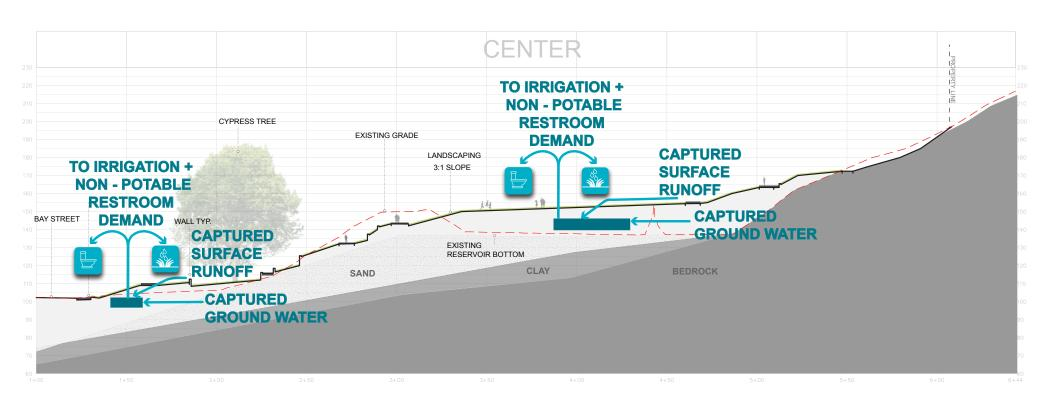




CONCEPT DESIGN - SUSTAINABILITY



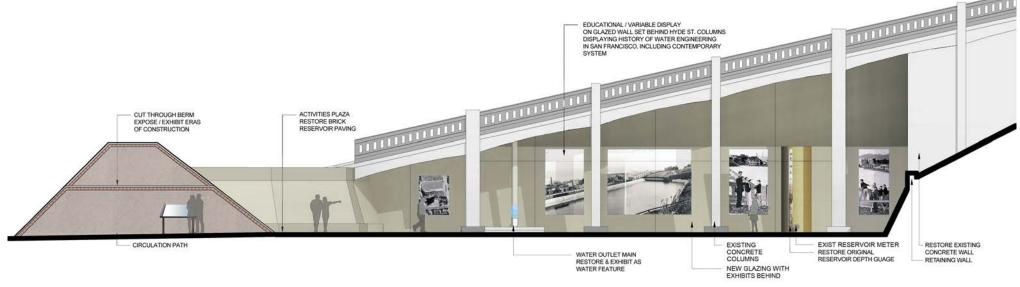





CONCEPT DESIGN - SITE WATER STRATEGY













CONCEPT DESIGN - PRESERVATION & EDUCATION







San Francisco Arts Commission Public Art Program



Artist Candidate Pool

Artist Selection Panel

Community Involvement

Arts Commission Oversight



Lena Wolff *Tree of Life*Photographer: Bruce Damonte

ARTIST SELECTION & ARTWORK PROPOSAL





How to get involved....

- Sign up for our newsletter for updates about the project and upcoming public meetings: www.sfartscommission.org
- Attend the public art panel and proved public comment.
- Attend the Artist Orientation Meeting
- Check out the final proposals and give us your feedback

BE A PART OF THE PROCESS





CONCEPT DESIGN - MAIN LAWN







CONCEPT DESIGN - OVERALL VIEW







THANK YOU www.franciscopark.org



